
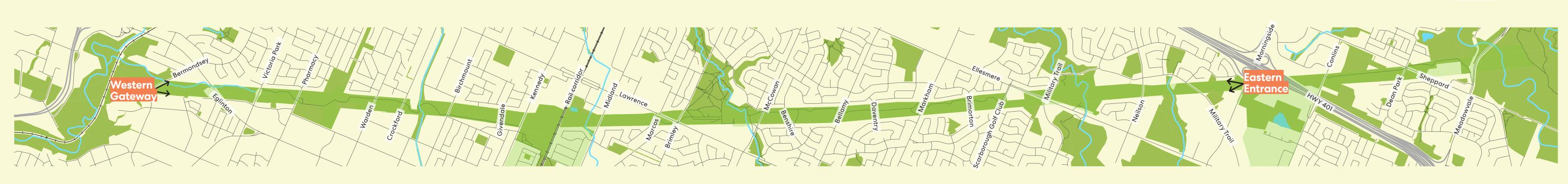
in collaboration with: Visualization Toolkit Western Gateway / Eastern Entrance





FUTURE LANDSCAPES

GATEWAYS:

These open spaces will utilize a variety of planting types (e.g. gardens) to emphasize the grand entrance into The

Restricted areas such as around Highway 401 and accompanying infrastructur can be visually and physically buffered with planting!






Perkins&Will

ELLESMERE

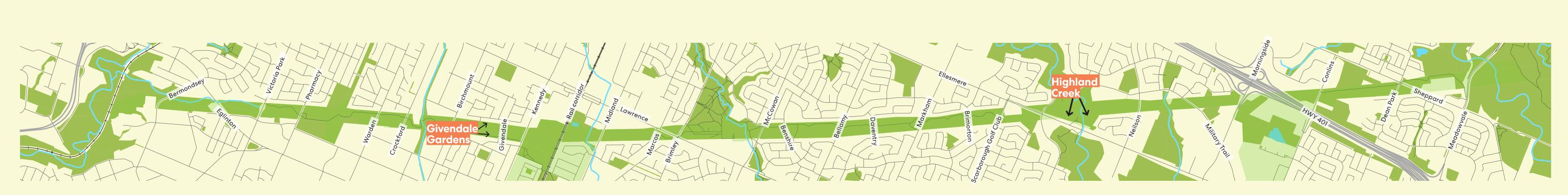
RAVINE CROSSING





Visualization Toolkit Givendale Gardens / Highland Creek





GARDENS:

We heard from our public engagement that gardens are important to foster stewardship and sense of community. By enhancing connections to the adjacent neighbourhoods, these gardens can serve a greater local value!

The new bridge crossing across Highland Creek will create new links to existing cycling and pedestrian infrastructure such as the Upper Highland Creek Pan Am Path to the south.

FUTURE LANDSCAPES






Visualization Toolkit Child's Eye View

MEADOWS: Restoring The Meadoway will create a vibrant landscape delivering benefits such as: increased ecosystem resilience and biodiversity; supporter of pollinator services and pest control; and facilitation of recreational and community activities that support active and healthy lifestyles.









Visualization Toolkit Wetland Zone





Perkins&Will





Meadows are habitat for important ecological communities. Important ecological communities. The Meadoway will serve as year-round habitat for some species, while providing a migrating corridor for others passing through, as they fuel up for their journey to warmer over-wintering regions.

Visualization Toolkit Morningside Meadows

seeded with native wildflowers









Visualization Toolkit Typical Road Crossing









Visualization Toolkit 4-Way Multi-Use Trail Intersection



in collaboration with:







Visualization Toolkit Highland Creek Crossing

SCAN ME!

Open your phone camera and point it at the QR code, then tap! A notification should pop up with a link to a kuula.co site. Tap on it and immerse yourself in the site! Android users may need to download a QR Reader app.







in collaboration with:





Visualization Toolkit **Ellesmere Ravine Crossing**

SCAN ME!

Open your phone camera and point it at the QR code, then tap! A notification should pop up with a link to a kuula.co site. Tap on it and immerse yourself in the site! Android users may need to download a QR Reader app.







in collaboration with:





Visualization Toolkit Urban Agriculture



in collaboration with:



Perkins&Will



LET US KNOW WHAT YOU THINK!